

Grid Coordinates: 353616, 240743 Horizontal Field of View: 90° Visualisation Type: 1

Make, Model, Sensor: Sony A7 II, FFS a0D: 48m

Enlargement Factor: 96% @ A1 width Focal Length: 50mm

date 25 JANUARY 2024
drawing number drawn by JFr
checked MBe
QA DJo

client The STL Group project title Land East of Hereford drawing title Summer Photoviewpoint EDP 4



Registered office: 01285 740427 www.edp-uk.co.uk info@edp-uk.co.uk Projection: Cylindrical Make, Model, Sensor: Sony A7

Make, Model, Sensor: Sony A7 II, FFS a0D: 47m Enlargement Factor: 96% @ A1 width Focal Length: 50mm date 25 JANUARY 2024
drawing number drawn by Checked MBe
QA MBe

client The STL Group project title Land East of Hereford

drawing title Summer Photoviewpoint EDP 5



Make, Model, Sensor: Sony A7 II, FFS a0D: 47m
Enlargement Factor: 96% @ A1 width Focal Length: 50mm

date 25 JANUARY 2024
drawing number drawn by Checked MBe
QA MBe

The STL Group project title Land East of Hereford drawing title Summer Photoviewpoint EDP 6



the environmental dimension partnership

Registered office: 01285 740427 www.edp-uk.co.uk info@edp-uk.co.uk

Www.edp-uk.co.uk info@edp-uk.co.uk

Wake, Model, Sensor:

Cylindrical Savasi, 241612 Height of Camera:

Cylindrical Cylindrical Make, Model, Sensor:

Cylindrical Savasi, 241612 Height of Camera:

1.6m

Sony A7

Grid Coordinates: 354081, 241672 Horizontal Field of View: 90°


 L:18
 Height of Camera:
 1.6m
 Distance:
 1.4km

 Make, Model, Sensor:
 Sony A7 II, FFS
 aOD:
 54m
 Enlargement Factor: 96% @ A1 width Focal Length: 50mm

date 25 JANUARY 2024
drawing number edp6719_d016b
JFr
checked MBe
QA DJo

client The STL Group project title Land East of Hereford

drawing title Summer Photoviewpoint EDP 7



Grid Coordinates: 355501, 241592 Horizontal Field of View: 90° the environmental dimension partnership

Registered office: 01285 740427 www.edp-uk.co.uk info@edp-uk.co.uk

Www.edp-uk.co.uk info@edp-uk.co.uk

Wake, Model, Sensor:

Cylindrical Make, Model, Sensor:

Cylindric

Make, Model, Sensor: Sony A7 II, FFS aOD: 92m

Enlargement Factor: 96% @ A1 width Focal Length: 50mm

date 25 JANUARY 2024
drawing number drawn by Checked MBe
QA MBe

client The STL Group project title Land East of Hereford



Grid Coordinates: 355600, 240912 Horizontal Field of View: 90° the environmental dimension partnership and Visualisation Type: 1

Make, Model, Sensor: Sony A7 II, FFS a0D: 87m
Enlargement Factor: 96% @ A1 width Focal Length: 50mm

date 25 JANUARY 2024
drawing number edp6719_d016b
JFr
checked MBe
QA DJo

client The STL Group project title Land East of Hereford drawing title Summer Photoviewpoint EDP 9



the environmental dimension partnership

Registered office: 01285 740427 www.edp-uk.co.uk info@edp-uk.co.uk

Www.edp-uk.co.uk

Www.edp-uk.co.uk

Wake, Model, Sensor:

Folkering to the containates: 353343, 244464

Date and Time: 23/08/2023 @ 11:55

Projection: Cylindrical Make, Model, Sensor: Sony A7

Folkering to the containates: 353343, 244464

Wake, Model, Sensor: Cylindrical Make, Model, Sensor: Sony A7

Folkering to the containates: 353343, 244464

Wake, Model, Sensor: Cylindrical Make, Model, Sensor: Cylindrical Make,

Make, Model, Sensor: Sony A7 II, FFS aOD: 61m

Enlargement Factor: 96% @ A1 width Focal Length: 50mm

date 25 JANUARY 2024
drawing number drawn by JFr
checked MBe
QA DJo

The STL Group project title Land East of Hereford




Height of Camera: 1.6m Distance: 1.2km
Make, Model, Sensor: Sony A7 II, FFS a0D: 49m
Enlargement Factor: 96% @ A1 width Focal Length: 50mm

date 25 JANUARY 2024
drawing number drawn by Checked MBe
QA MBe

drawing title Summer Photoviewpoint EDP 11

client The STL Group project title Land East of Hereford





Registered office: 01285 740427 www.edp-uk.co.uk info@edp-uk.co.uk

Grid Coordinates: **356031, 239129** Date and Time: 23/08/2023 @ 13:36 Height of Camera: 1.6m Projection: Planar

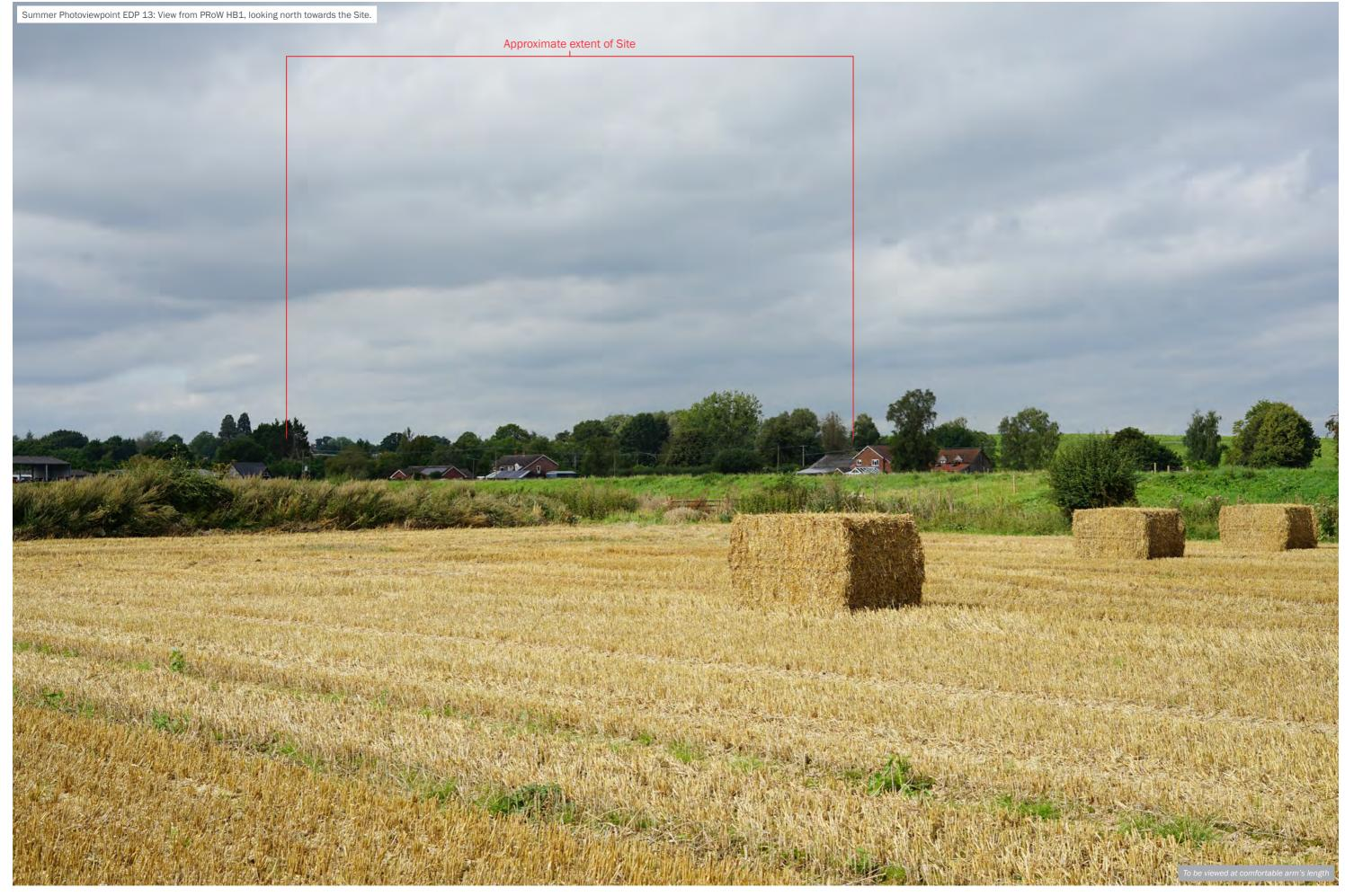
Visualisation Type: 1

Horizontal Field of View: 39.6° Make, Model, Sensor: Sony A7 II, FFS

Enlargement Factor: 100% @ A3

Direction of View: 300° Distance: 2.2km 48m aOD: Focal Length: 50mm date 25 JANUARY 2024 drawing number drawn by JFr MBe QA DJo

The STL Group drawing title Summer Photoviewpoint EDP 12





Registered office: 01285 740427 www.edp-uk.co.uk info@edp-uk.co.uk

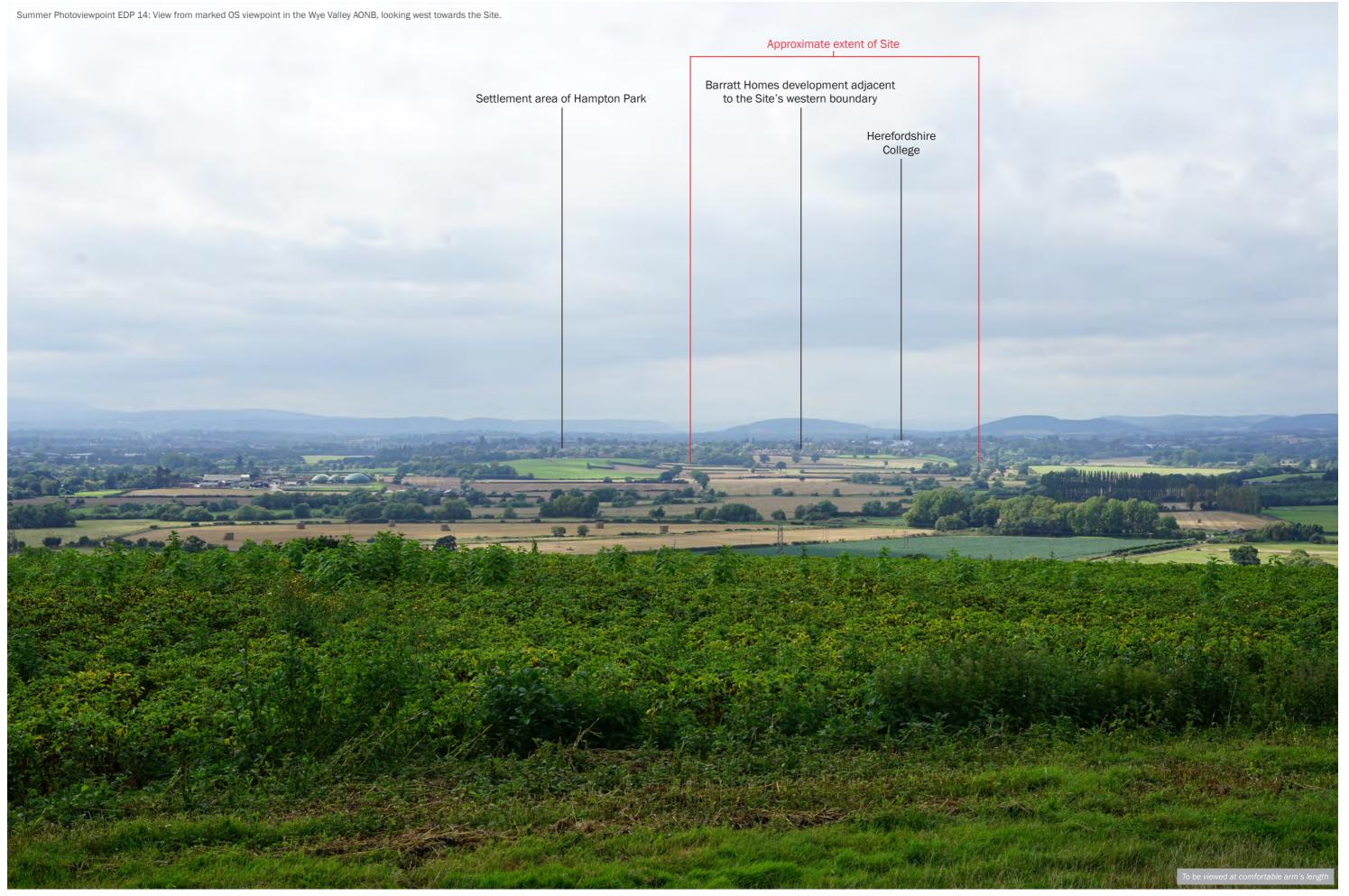
Grid Coordinates: **354240, 238399** Date and Time: 23/08/2023 @ 14:20 Height of Camera: 1.6m Projection: Planar Visualisation Type: 1

Horizontal Field of View: 39.6° Make, Model, Sensor: Sony A7 II, FFS Enlargement Factor: 100% @ A3

aOD: 47m Focal Length: 50mm date 25 JANUARY 2024
drawing number drawn by JFr
checked MBe
QA DJo

The STL Group

client





Registered office: 01285 740427 www.edp-uk.co.uk info@edp-uk.co.uk

Grid Coordinates: **357776, 238570** Date and Time: 23/08/2023 @ 14:41 Height of Camera: 1.6m Projection: Planar

Visualisation Type: 1

Horizontal Field of View: 39.6° Make, Model, Sensor: Sony A7 II, FFS Enlargement Factor: 100% @ A3

Direction of View: 300° **121**m aOD: Focal Length: 50mm date 25 JANUARY 2024 drawing number edp6719_d016b JFr checked MBe QA DJo

The STL Group drawing title Summer Photoviewpoint EDP 14